
## INTERNATIONAL SKI CLUB OF GENEVA

## POINTE DE BELLEVUE SATURDAY 14 JUNE 2025 13KM - ELEVATION GAIN 1320M/LOSS 740M DIFFICULT

The trail begins at the village of Troistorrents and climbs to the magnificent viewpoint at Bellevue. At the top we will have a 360-degree view and enjoy views of such icons as Mont Blanc, Grands Combin, and la Dent d'Hérens.

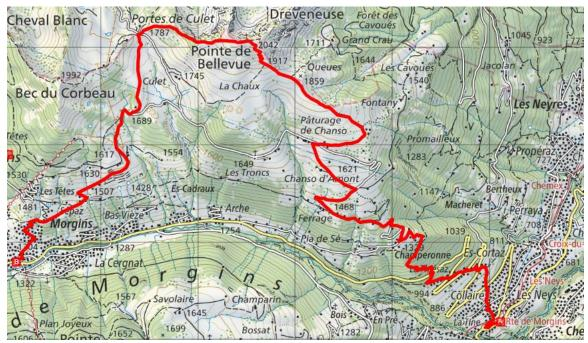
We will meet at the station of Route de Morgins and hike up through the village of Troistorrents. The hike begins steeply and continues through a forest before opening into fields of wildflowers with amazing views of La Dents du Midi. We will stop for lunch before taking the steep path up to Pointe de Bellevue (2041m) where we will spend some time enjoying the view. After trying to name all the peaks we can see at the top, we will descend to the resort of Morgins to catch the bus for the return home.



**Inscription:** by email to <a href="mailto:ctruesdell@hotmail.com">ctruesdell@hotmail.com</a> before 18:00hrs 13 June. Hike is limited to 12 people

## I need to know:

- 1) Your first and last name
- 2) An email address you can reached on the weekend
- 3) Your mobile number
- 4) Comparable hikes you have done this season; are you able to walk up and down hills for 5hrs. at normal speed?
- 5) Are you a SCIG member?

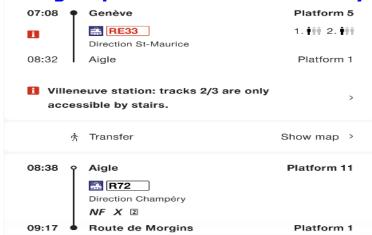


**To Bring:** good boots, hat, picnic lunch, drink, warm coat, rain gear, sunscreen, sunglasses, collapsible poles (optional)

Price: Train (to be bought individually) from Geneva to Route de Morgins: ½ price abonnement 23.10 CHF; return journey from Morgins 26.70 CHF; plus ski club tax: 5 CHF (members) 15 CHF (Non-members);

**Rendezvous:** 7:08 departure at Cornavin station on the platform, currently platform 5. Train direction St-Maurice. Change trains in Aigle for the 08:38 from platform 11 (direction Champéry) to Route de Morgins, arriving at 09:17.

Caroline will meet group on the train in Monthey-Ville.



**Return: Trains from Morgins depart at 45 mins past the hour** to catch connection to Geneva. We will aim for the 16:45 which should get you to Cornavin at 19:21.

**Leader:** Caroline Truesdell ctruesdell@hotmail.com +41 79 290 5068

Walking time: About 5.5 hours Transport: train

**Confirmation or cancelation of the hike:** If the weather forecast is bad, I will cancel on Friday.

- By registering, you agree that you are fit for this level of hike and/or that you have previously participated in a hike with SCIG.
- By registering, you confirm that you carry insurance against accidents and mountain rescue, in particular helicopter rescue operations. (See REGA: <a href="https://www.rega.ch/en/home.aspx">https://www.rega.ch/en/home.aspx</a>) Check with your employer to see if you are properly insured.
- The Hike Leader and SCIG disclaim any and all liability for accidents related to this hike.